Appendix G Air Quality Monitoring Results

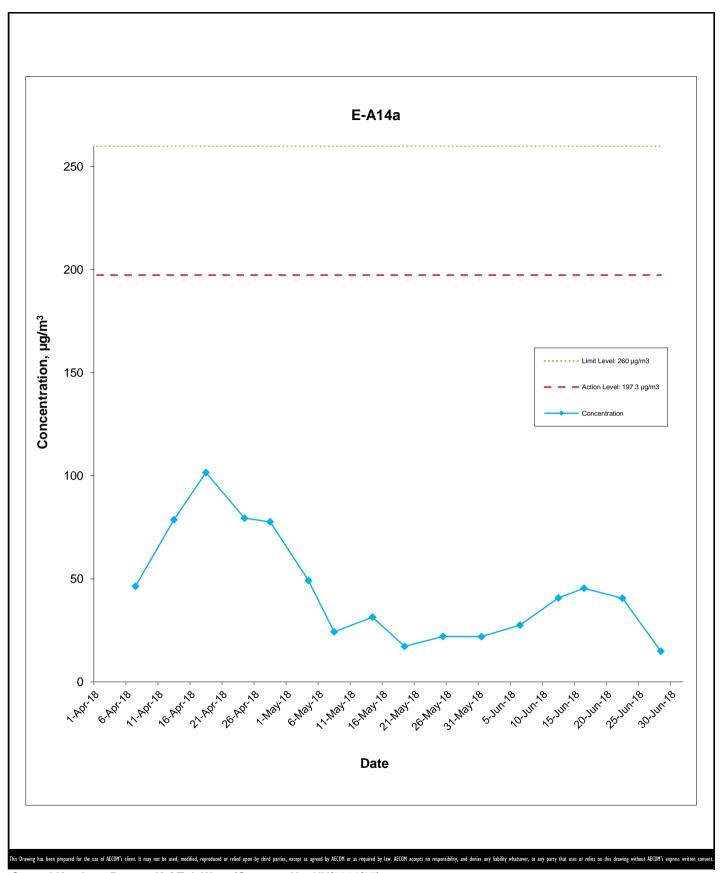
24-hour TSP Monitoring Results at Station E-A14a (Block B, Merit Industrial Centre)

	Weather	Air	Atmospheric	Flow F	Rate (m³/min.)	Av. flow	Total vol.	Filter W	eight (g)	Particulate	Elapse	e Time	Sampling	Conc.
Date	Condition	Temp. (°C)	Pressure (hPa)	Initial	Final	(m³/min)	(m ³)	Initial	Final	weight(g)	Initial	Final	Time(hrs.)	(µg/m³)
6-Jun-18	Cloudy	27.2	1005.0	1.31	1.31	1.31	1889.3	2.6642	2.7162	0.0520	6593.22	6617.22	24.00	27.5
12-Jun-18	Fine	27.5	1002.4	1.31	1.31	1.31	1889.3	2.6185	2.6954	0.0769	6617.22	6641.22	24.00	40.7
16-Jun-18	Cloudy	28.4	1003.6	1.31	1.31	1.31	1889.3	2.6136	2.6993	0.0857	6641.22	6665.22	24.00	45.4
22-Jun-18	Sunny	30.0	1005.9	1.31	1.31	1.31	1889.3	2.6102	2.6869	0.0767	6665.22	6689.22	24.00	40.6
28-Jun-18	Sunny	29.7	1007.0	1.31	1.31	1.31	1889.3	2.5624	2.5905	0.0281	6689.22	6713.22	24.00	14.9
													Average	33.8
													Minimum	14.9
													Maximum	45.4

Appendix G Air Quality Monitoring Results

1-hour TSP Monitoring Results at Station E-A14a (Block B, Merit Industrial Centre)

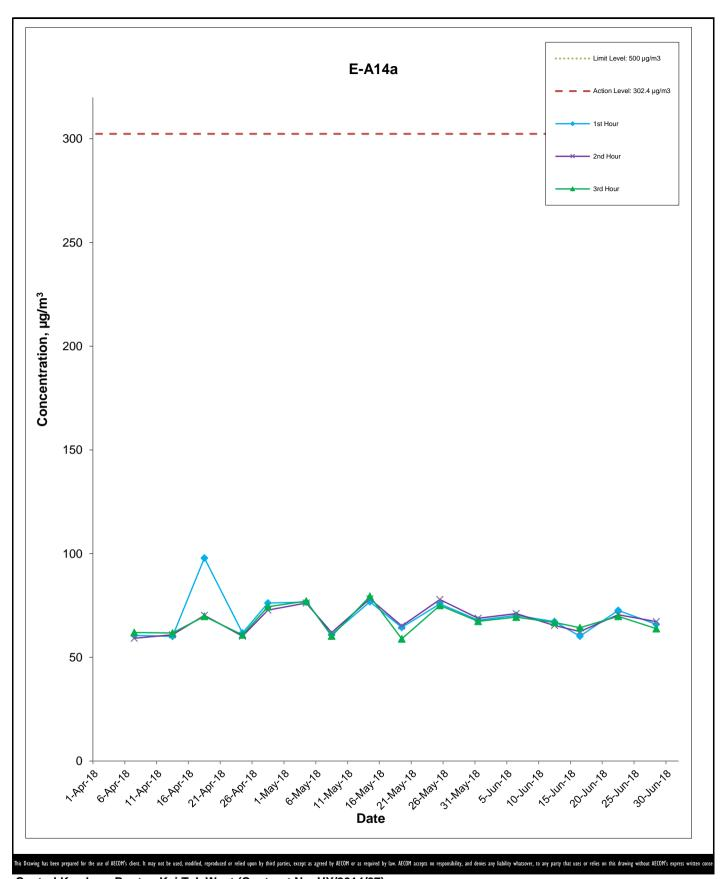
	Start		1st Hour	2nd Hour	3rd Hour
	Time	Weather	Conc.	Conc.	Conc.
Date	(hh:mm)	Condition	(µg/m³)	(µg/m³)	(µg/m³)
6-Jun-18	12:49	Cloudy	70.2	71.1	69.4
12-Jun-18	13:26	Fine	67.2	65.4	66.8
16-Jun-18	10:45	Sunny	60.2	62.4	64.3
22-Jun-18	10:58	Fine	72.6	70.5	69.8
28-Jun-18	13:20	Sunny	65.9	67.2	63.8
				Average	67.1
				Min	60.2
				Max	72.6



Central Kowloon Route - Kai Tak West (Contract No. HY/2014/07)



Date: July 2018 Appendix G

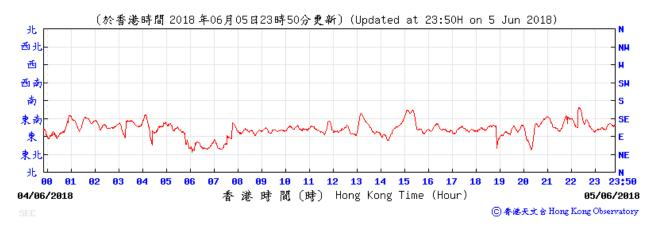


Central Kowloon Route - Kai Tak West (Contract No. HY/2014/07)

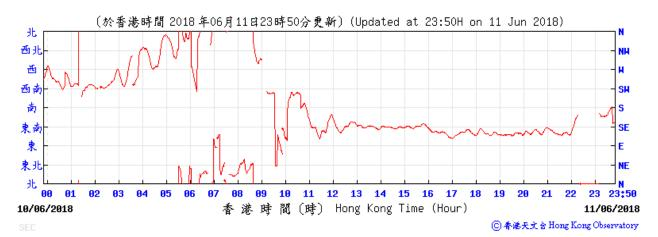


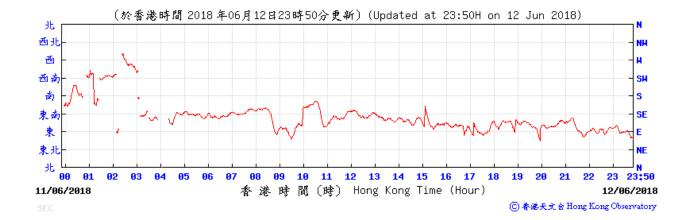
Date: July 2018 Appendix G

Data of Wind Direction Extracted from Kai Tak Wind Station of the Hong Kong Observatory

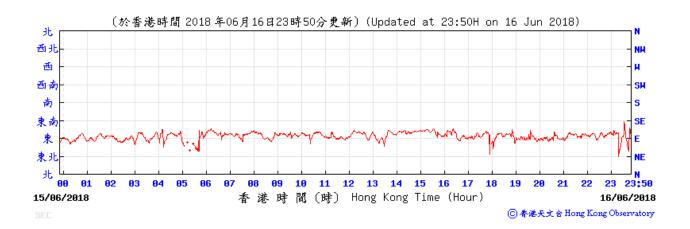




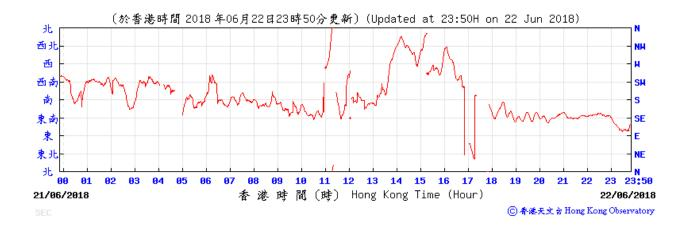




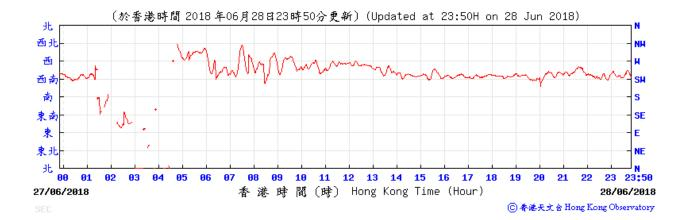












Data of Wind Speed Extracted from Kai Tak Wind Station of the Hong Kong Observatory



